LONG-FOOTED POTOROO DETECTION REPORT

Mount Buck – Old Bonang Highway

Curlip Forest Block - East Gippsland

827-515-0006 and 827-513-0017

Report on Long-Footed Potoroo (*Potorous longipes*) detection within and adjacent to VicForests scheduled logging coupes 827-515-0006 and 827-513-0017

Abstract

The Long-footed Potoroo (*Potorous longipes*) is listed as 'endangered' in Australia under the Environment Protection and Biodiversity Conservation Act 1999 (EPBC Act); 'endangered internationally under the The International Union for the Conservation of Nature (IUCN) "IUCN Red List of Threatened Species"; and 'threatened' in Victoria under the Flora and Fauna Guarantee Act 1988 (FFG Act).

A small section of VicForests' scheduled logging coupe 827-515-0006 was investigated to assess the presence/absence of Long-footed Potoroos (*Potorous longipes*). A Long-footed Potoroo was identified during this investigation within scheduled and "taped out" logging coupe 827-515-0006. This investigation concludes that VicForests, within coupe 827-515-0006 have scheduled logging in an area of forest currently inhabited by the endangered Long-footed Potoroo and management actions as set out in the relevant legislation listed below must be enacted before any logging is undertaken in the area.

Relevant Legislation

The detection of the endangered Long-footed Potoroo within and adjacent to VicForests' scheduled and "taped out" logging coupes 827-515-0006 and 827-513-0017 requires appropriate responsive management action including in order to comply with:

- 1. the Flora and Fauna Guarantee Act (1988) ("FFGA") "Action Statement No. 58 (revised in 2009) for the Long-footed Potoroo *Potorous longipes*' Appendix I 'Prescriptions to be applied in State Forest", and;
- 2. the Code of Practice for Timber Production 2014, Department of Environment and Primary Industries, The State of Victoria, 2014, and;
- 3. the "Management Standards and Procedures for timber harvesting operations in Victoria's State forests 2014", Department of Environment and Primary Industries, The State of Victoria, 2014, and:
- 4. the "Planning Standards for timber harvesting operations in Victoria's State forests 2014, Appendix 5 to the Management Standards and Procedures for timber harvesting operations in Victoria's State forests 2014", Department of Environment and Primary Industries, The State of Victoria, 2014

Status of site

Coupe 827-515-0006 is scheduled and "taped out" in the field for logging and coupe 827-513-0017 is scheduled for logging.

Date of Investigation

11/06/2016 - 24/06/2016

Date of report


27/06/2016

Surveyors

Owen Hanson, Andrew Lincoln and Goongerah Environment Centre June Citizen Science Survey Camp

Authors

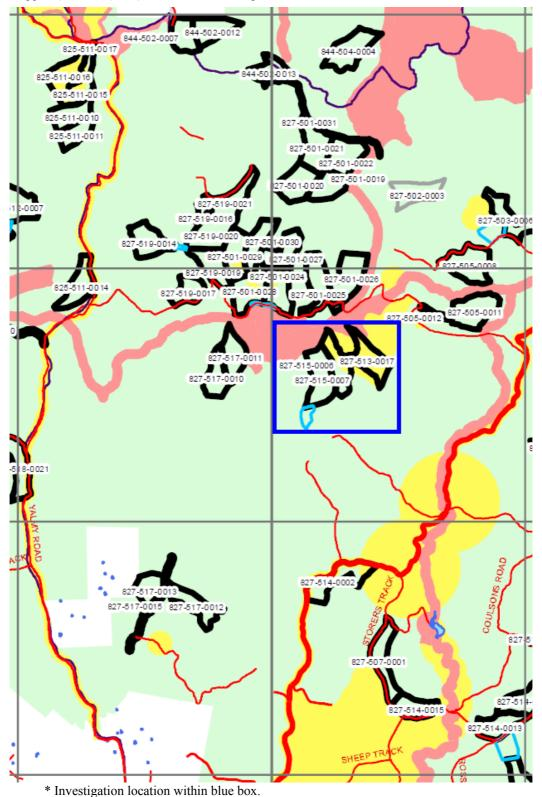
Andrew Lincoln, asl80@hotmail.com Fauna and Flora Research Collective Inc.; Goongerah Environment Centre geco.media@gmail.com



Location details

Within and adjacent to scheduled logging coupes 827-515-0006 and 827-513-0017 off Old Bonang Highway in the "Curlip Forest Block" of East Gippsland.

Figure A. Detail from: "Approved Timber Release Plan Map – 2013-2016 Change Map; August 2015 (with all approved amendments applied) Orbost (West)", VicForests, 31 August 2014



Method (Remote Camera Survey – method used)

Remote Camera Survey [10/06/2016 – 24/06/2016]

Survey technique and Method used:

- 1. On the 11/06/2016 within VicForests scheduled logging coupe 827-515-0006 a motion triggered infra-red night vision capable camera was deployed directed at a steel container with a bait attractant comprising of oats, honey, peanut butter and truffle oil.
- 2. The camera was placed at the following location and was configured with the following settings:

Camera Details	Waypoint:	POTCAM1 MTBUCK	
	Location (GDA94/UTM):	55 H 631235 // 5838373	
	Brand/Type	Reconyx HC500 Hyperfire	
	Mode/Settings	5 Pictures	

- 3. On the 24/06/2016 the cameras were retrieved from the field.
- 4. The picture captured on the camera was inspected for the presence, among other fauna species, of the Long-footed Potoroo.
- 5. See the "Results" section below for further details of the detection of the Long-footed Potoroo.

Figure B. "POTCAM1 MTBUCK" camera placement location at: 55 H 631235 // 5838373 (GDA94 UTM)



Method 2a (analysis/recommendations/legislation considered [as at August 2015])

From: "Flora and Fauna Guarantee Act (1988) Action Statement No. 58 (revised in 2009) for the Long-footed Potoroo [including] Appendix I 'Prescriptions to be applied in State Forest" 1

"Conservation Objective

Long term objective

To ensure that the Long-footed Potoroo can survive, flourish and retain its potential for evolutionary development in the wild.

Intended Management Actions

The intended management actions listed below are further elaborated in DSE's Actions for Biodiversity Conservation (ABC) system. Detailed information about the actions and locations, including priorities, is held in this system and will be provided annually to land managers and other authorities. It is intended that the targets specified below be met within the five year timeframe of this Action Statement.

. .

Action 4

Protect Long-footed Potoroo habitat at detection sites on public land outside the Core Protected Area

Establish additional protected areas where Long-footed Potoroos have been detected in State forest or other public land outside the Core Protected Area. In State forest, apply the protection measures specified in Appendix I. The protection measures will be formally reviewed in 2014.

Responsibility: DSE, VicForests

Appendix I: Prescriptions to be applied in State forest:

- 1. Each Long-footed Potoroo (LFP) detection site outside the Core Protected Area will generate a Special Management Zone (SMZ) of approximately 150 ha.
- 2. As far as possible, SMZ boundaries will follow recognisable landscape features such as ridges, spurs and watercourses.
- 3. Within each SMZ, at least one third (~50 ha) will be protected from timber harvesting and new roading.
- 4. This will be known as Long-footed Potoroo Retained Habitat.
- 5. The LFP Retained Habitat will include the best LFP habitat in the SMZ, which will generally be in gullies and on lower, sheltered slopes.
- 6. The LFP Retained Habitat may include areas otherwise unavailable for timber harvesting due to restrictions under the Code of Practice for Timber Harvesting.
- 7. The SMZ will also have a general restriction of one third of the total area that can be harvested in any three year period. If more than one coupe is to be harvested in an SMZ in the same year, the coupes must be separated by at least the equivalent of another coupe width.
- 8. The SMZ, with the LFP Retained Habitat clearly delineated, will be shown as part of the Forest Management Area zoning scheme.
- 9. The SMZ will be designed by DSE, in consultation with VicForests, and approved by DSE.
- 10. If the ~150 ha area includes any part of an existing conservation reserve or Special Protection Zone (SPZ), these areas will retain their existing reservation or zoning status but will be considered for inclusion as part of the area of retained habitat. In such cases, the final area designated as SMZ may be correspondingly smaller."

^{1 &}quot;Flora and Fauna Guarantee Act (1988) ("FFGA") Action Statement No. 58 (revised in 2009) for the Long-footed Potoroo *Potorous* longipes", [when published] Department of Sustainability and Environment's, Victorian Government Department of Sustainability and Environment [now Department of Environment and Primary Industries], Melbourne, August 2009, pp. 7-8, 13

Method 2b (analysis/recommendations/legislation considered [as at August 2015])

From: "Management Standards and Procedures for timber harvesting operations in Victoria's State forests 2014", Department of Environment and Primary Industries, The State of Victoria, 2014.²

"2. Planning and Record Keeping2.1 FMZ and planning information

2.1.1.3 Where evidence of a value that requires protection via the establishment or amendment of an SPZ or SMZ is found in the field application must be made to the Secretary or delegate prior to commencement of the timber harvesting operation to create or amend an SPZ or SMZ in accordance with Appendix 5 the Planning Standards. SMZ applications must be accompanied by an SMZ plan and must be complied with during timber harvesting operations.

4. Biodiversity 4.2 Fauna

4.2.1.1 Apply management actions for rare and threatened fauna identified within areas affected by timber harvesting operations as outlined in Appendix 3 Table 13 (Rare or threatened fauna prescriptions).

Table 13 Rare or threatened fauna and invertebrate prescriptions.

FMA	Common name	Scientific name	Management action
East Gippsland	Long-footed Potoroo	Potorous longipes	Where evidence of this value is found in the field follow clause 2.1.1.3 of this document using table 4 in Appendix 5 the Planning Standards for information.



^{2 &}quot;Management Standards and Procedures for timber harvesting operations in Victoria's State forests 2014", Department of Environment and Primary Industries, The State of Victoria, 2014, p. 23, 32, 36, 76, 79

From: "Planning Standards for timber harvesting operations in Victoria's State forests 2014, Appendix 5 to the Management Standards and Procedures for timber harvesting operations in Victoria's State forests 2014"³

"4. Biodiversity

4.2 Fauna – fixed zoning

4.2.1 Statewide

4.2.1.1 Plan management actions for rare and endangered fauna in accordance with Table 3 (Fixed FMZ rules for fauna) below.

4.2.1.2 Maintain FMZ schemes for rare and endangered fauna in accordance with Table 3 (Fixed FMZ rules for fauna) below.

4.3 Fauna - detection based zoning

4.3.1 Statewide

4.3.1.1 Apply the management actions outlined in Table 4 (Detection based FMZ rules for fauna) below for zoned rare or threatened fauna.

4.3.1.2 Implement FMZ amendments and reviews in accordance with Table 4 (Detection based FMZ rules for fauna) below for new verified rare or threatened fauna records and FMZ amendment requirements outlined in section 2.

Table 4 Detection based FMZ rules for fauna.

FMA	Common name	Scientific name	Zoning management actions	Management actions	Review
East Gippsla nd	Long- footed Potoroo	Potorous longipes	Establish a SMZ of approximately 150 ha for each Longfooted Potoroo detection site that is outside the Core Protected Area (i.e. within existing SPZ and conservation reserves). As far as possible, SMZ boundaries will follow recognisable landscape features such as ridges, spurs and watercourses.	Within each SMZ, at least one third (50 ha) will be protected from timber harvesting and new roading. This will be known as Long-footed Potoroo Retained Habitat. The LFP Retained Habitat will include the best LFP habitat in the SMZ, which will generally be in gullies and on lower, sheltered slopes. The LFP Retained Habitat may include areas otherwise unavailable for timber harvesting due to restrictions under the Code. The SMZ will also have a general restriction of one third of the total area that can be harvested in any three year period. If more than one coupe is to be harvested in a SMZ in the same year, the coupes must be separated by at least the equivalent of another coupe width. The SMZ, with the LFP Retained Habitat clearly delineated, will be shown as part of the Forest Management Area zoning scheme. If the 150 ha area includes any part of an existing conservation reserve or SPZ, these areas will retain their existing reservation or zoning status but will be considered for inclusion as part of the area of retained habitat. In such cases, the final area designated as SMZ may be correspondingly smaller.	

^{3 &}quot;Planning Standards for timber harvesting operations in Victoria's State forests 2014, Appendix 5 to the Management Standards and Procedures for timber harvesting operations in Victoria's State forests 2014", Department of Environment and Primary Industries, The State of Victoria, 2014, pp. 16, 17, 20, 44


Results 1 – Figures 1. and Figure [maps] 2-3.

Summary

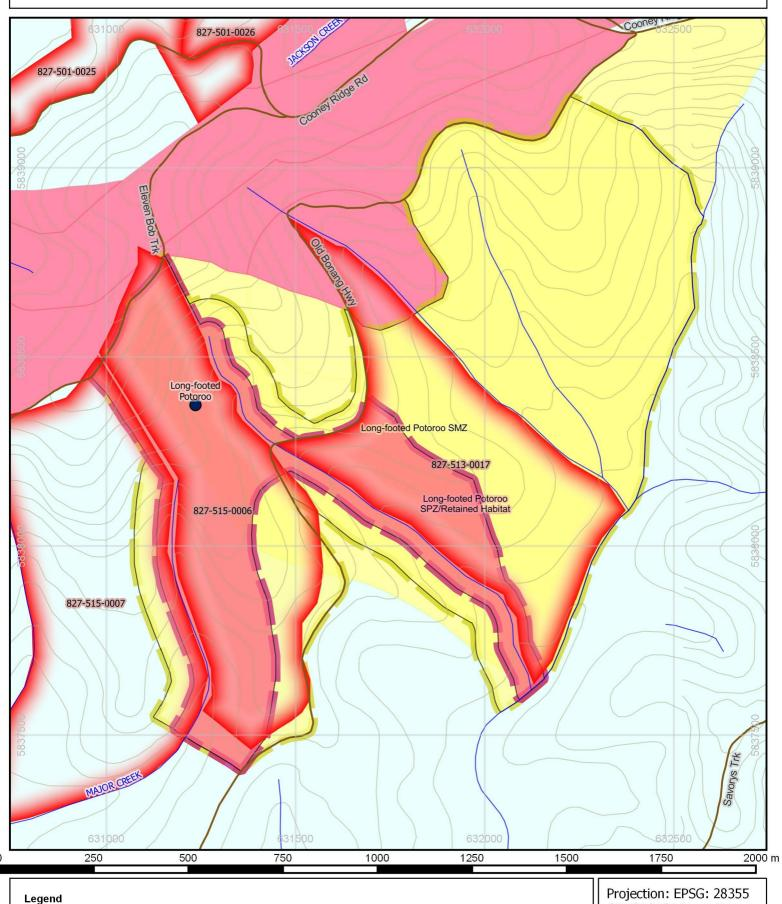
The presence of the Long-footed Potoroo (*Potorous longipes*) was detected on the remote survey camera deployed within the study location. Three photographs of the Long-footed Potoroo were obtained at approximately 10:30 pm on the 11 June 2016. These photographs with their corresponding details including date, time and location of recording are presented below.

Following the images below are two maps (Figures 2-3.) showing the spatial location of the Long-footed Potoroo detection location and this report's recommended amendments to the Forest Management Zone scheme.

Figure 1. "POTCAM1 MTBUCK", Long-footed Potoroo detection; 55 H 631235 5838373 (GDA94 UTM))

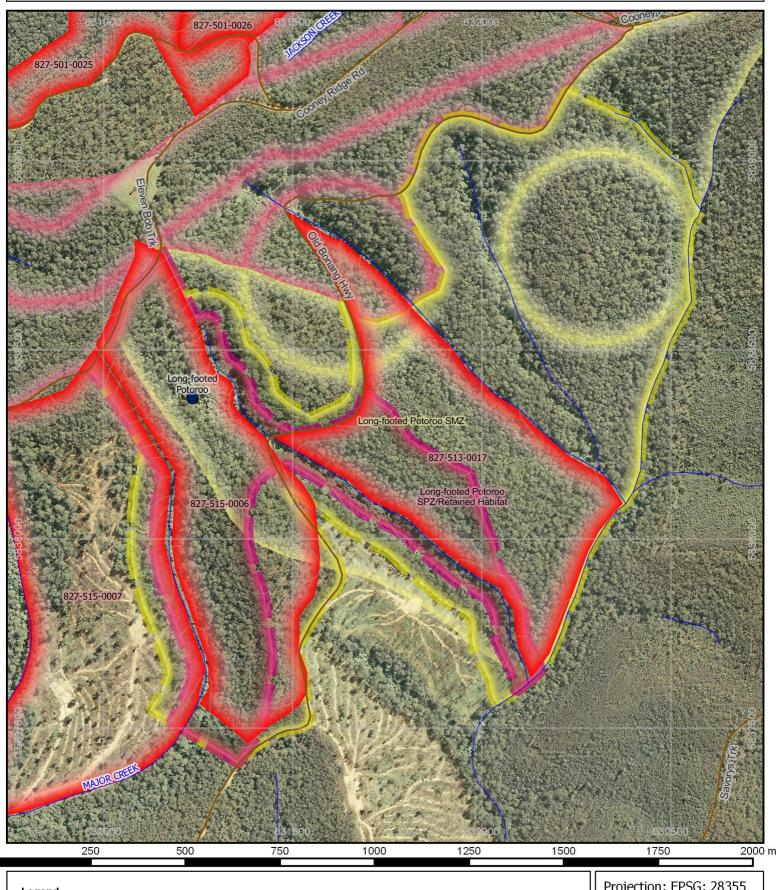


Results 1. Figure 2. - Long-footed Potoroo detection location and recommended management zoning



Legend GDA94/MGA Zone 55 Scheduled Logging Coupes Long-footed Potoroo Special Management Zone Remote Camera (VicForests, TRP) **Detection Location** [Approved_TRP_August_2015] General Management Zone Map Scale: 150ha propsed Forest Management Zones [existing] Roads 1:10,000 Special Management Zone [FMZ100; DEPI; June 2014] Watercourses 50ha proposed Retained Habitat Special Protection Zone Contours 26 June 2016

Results 1. Figure 3. - Long-footed Potoroo detection location and recommended management zoning



Legend

- Long-footed Potoroo Remote Camera
 Detection Location
- 150ha propsed Special Management Zone
- 50ha proposed Retained Habitat
- Scheduled Logging Coupes (VicForests, TRP) [Approved_TRP_August_2015]

Forest Management Zones [existing] [FMZ100; DEPI; June 2014]

- Special Protection Zone
- Special Management Zone
 General Management Zone

Roads

- Watercourses
- Contours

Projection: EPSG: 28355 GDA94/MGA Zone 55 N Map Scale: 1:10,000 26 June 2016

Results Summary/Discussion/Conclusions/Recommendations

Long-footed Potoroo detection records

- 1. A Long-footed Potoroo detection record was obtained on 11/06/2016 within scheduled logging coupe 827-515-0006 at the location detailed in the preceding "Results" section including Figures [maps] 2-3.
- 2. Figures [maps] 2-3. shows the "Long-footed Potoroo Detection" location.
- 3. The Long-footed Potoroo FFGA Action Statement requires that each "Long-footed Potoroo (LFP) detection site outside the Core Protected Area will generate a Special Management Zone (SMZ) of approximately 150 ha." Also, the FFGA Action Statement requires that "as far as possible, SMZ boundaries will follow recognisable landscape features such as ridges, spurs and watercourses", and "within each SMZ, at least one third (~50 ha) will be protected from timber harvesting and new roading," and that "this will be known as Longfooted Potoroo Retained Habitat." and that "the LFP Retained Habitat will include the best LFP habitat in the SMZ, which will generally be in gullies and on lower, sheltered slopes."
- 4. The "Planning Standards for timber harvesting operations in Victoria's State forests 2014, Appendix 5 to the Management Standards and Procedures for timber harvesting operations in Victoria's State forests 2014" requires the following for each Long-footed Potoroo detection:
 - "Establish a SMZ of approximately 150 ha for each Longfooted Potoroo detection site that is outside the Core Protected Area (i.e. within existing SPZ and conservation reserves). As far as possible, SMZ boundaries will follow recognisable landscape features such as ridges, spurs and watercourses.
 - Within each SMZ, at least one third (50 ha) will be protected from timber harvesting and new roading. This will be known as Long-footed Potoroo Retained Habitat. The LFP Retained Habitat will include the best LFP habitat in the SMZ, which will generally be in gullies and on lower, sheltered slopes. The LFP Retained Habitat may include areas otherwise unavailable for timber harvesting due to restrictions under the Code. The SMZ will also have a general restriction of one third of the total area that can be harvested in any three year period. If more than one coupe is to be harvested in a SMZ in the same year, the coupes must be separated by at least the equivalent of another coupe width. The SMZ, with the LFP Retained Habitat clearly delineated, will be shown as part of the Forest Management Area zoning scheme. If the 150 ha area includes any part of an existing conservation reserve or SPZ, these areas will retain their existing reservation or zoning status but will be considered for inclusion as part of the area of retained habitat. In such cases, the final area designated as SMZ may be correspondingly smaller."
- 5. In Environment East Gippsland v VicForests [2010 VSC 335] His Honour Justice Osborne included in his judgment criticism by a DSE biodiversity officer of a proposed LFP Retained Habitat area that failed to cover the detection site itself at [419]:
 - "1. The intent of the SMZ and especially the Retained Habitat (RH) is to provide protection for the habitat of the LfPs [Long-footed Potoroos] around the detection site, partly so we can demonstrate that we are NOT knowingly logging forest likely to be the home range of the individual detected.
 - "2. The home range of LfPs appears to be in the order of 10 to 20 ha, with some animals ranging over larger areas (up to 100 ha). Thus, the RH should be designed to try to capture an area of this order (ie low tens of ha) around the detection site (which is why the Action Statements states the RH is to be about 50 ha). Designing the RH so that it is greater than a few hundred metres from the detection site is not within the purpose and spirit of the prescription. Lee's recommended SMZ design places about half of the RH further than 500 m from the detection size and thus well outside the expected home range of the detected individual."

6. His Honour also stated at [420] that:

"The formulation of the retained habitat must [...] take into account each of the first, second and third detections."

- 7. Figures [maps] 2-3. shows a recommended Long-footed Potoroo "Special Management Zone" (SMZ) of approximately 150 ha for which the spatial delineation takes into account the ridges, spurs and watercourses of the local terrain and the remaining most proximate best available habitat for the species in the fragmented forested landscape surrounding the study location.
- 8. This "SMZ" contains an area of approximately 50 ha (the "Long-footed Potoroo Retained Habitat") of the best available habitat comprising the area of known Long-footed Potoroo occupancy.
- 9. The recommended "Long-footed Potoroo Retained Habitat", ~50 ha, shown in Figures [maps] 2-3. "takes into account" the detection and aims to cover, owing to what can be ascertained from the available evidence, the home range of the LFP's detected.
- 10. The Department of Environment, Land, Water and Planning (DELWP) must restrain VicForests and VicForests must refrain from logging within coupe 830-507-0023 until all necessary management actions triggered responsive to the Long-footed Potoroo detections detailed above are completed and should ensure that the recommended FFGA AS #58 LFP SMZ's with one third protected as LFP RH provided and shown in Figures [maps] 2-3. is implemented.
- 11. In addition, VicForests must conduct (and the Department of Environment, Land, Water and Planning must require that VicForests conduct) appropriate presence/absence surveys for the Long-footed Potoroo in all areas scheduled for logging within the distributional range of the Long-footed Potoroo prior to the commencement of any logging operations and implement responsive management actions that actually protect species threatened with extinction from the impacts of logging where they are found to exist in the forest.
- 12. The remote camera survey detailed within this report examined only a small portion of VicForests logging coupe 827-515-0006 and appropriate presence/absence surveys must be conducted throughout the entirety of coupe 827-515-0006 and adjacent coupe 827-513-0017.

